



Mônica Wallner-Kersanach¹, Luis Felipe Niencheski¹, Carlos de Andrade¹, Karina Attisano¹, Kayla Lima¹, Camila Sukekava¹, Leonardo Contreira¹, Daniel Costa¹, Joselene de Oliveira², Eunice Machado³, Alice Costa², Rodrigo Kerr¹, Luiza Dy Costa¹, Iarema Carvalho¹ and Carlos Fujita¹.

¹Federal University of Rio Grande, Rio Grande, Brazil. E-mail: monicawallner@furg.br
 ² Nuclear and Energy Research Institute, São Paulo, Brazil
 ³Federal University of Paraná, Pontal do Paraná, Brazil

Introduction







Studies of the South Western Atlantic Ocean Margin are important, mainly in the Southern Brazil, where the influence of submarine groundwater (SGD) on the ocean is evident. SGD acts as source of trace elements, which may influence primary productivity and changes in CO₂ diffusion to the ocean. These aspects may feedback the local atmospheric circulation and possible climate changes. In this context, an oceanographic cruise was planned by **INCT-Mar-COI** Project (CNPQ the 565062/2010-7) on January 2015 at the southern coastal shelf.

Objectives

- To verify the influence of discharge and advection processes of submarine groundwater on the coastal area
- To assess the amount of atmospheric
 carbon dioxide biologically
 transferred from the surface to the
 bottom of the ocean.

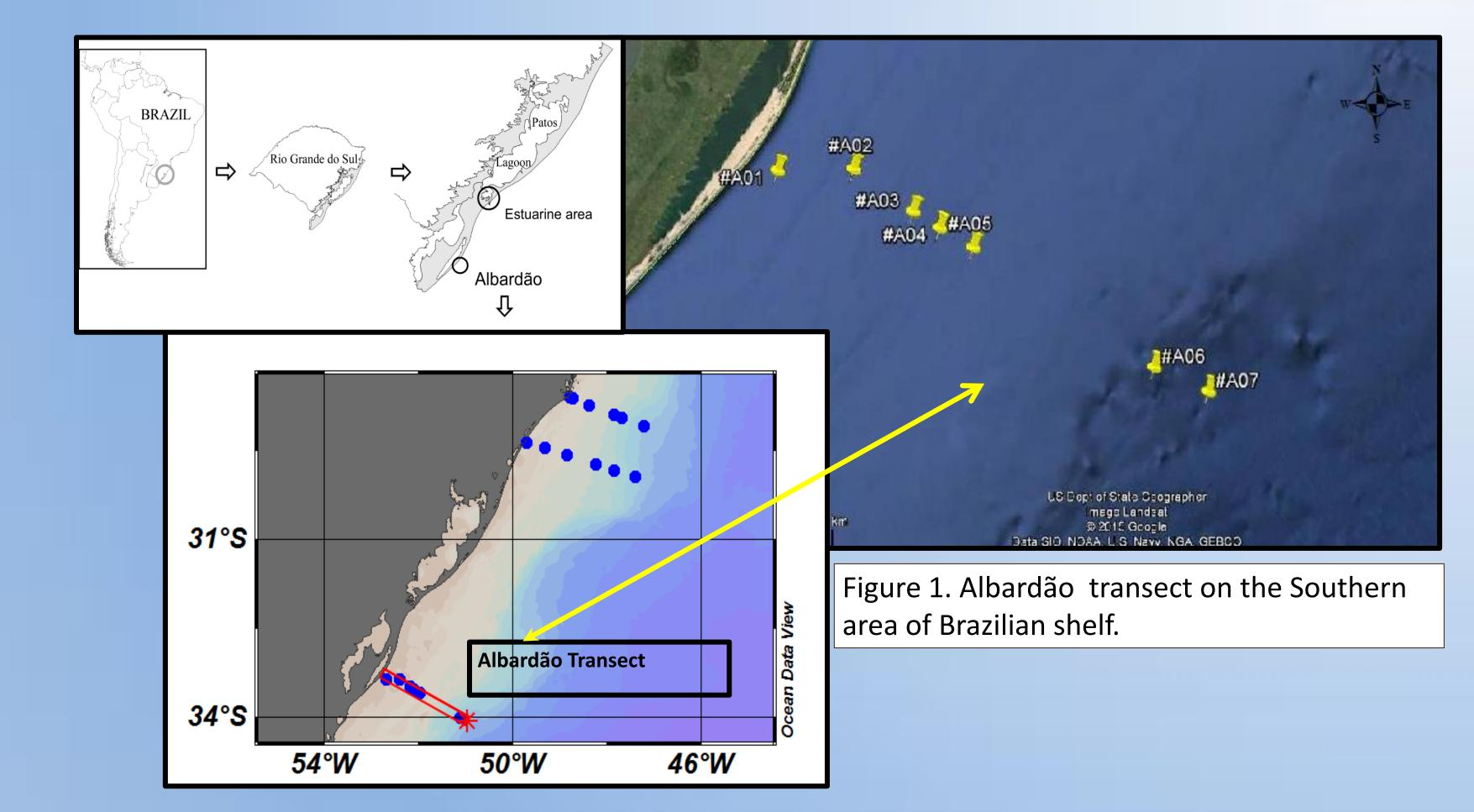
Sampling Design

- 3 transects (*Albardão*, *Torres* and *Santa Marta*)
- 6-7 stations on the horizontal profile
- 2-5 stations on the vertical one
- Depths: 20 to 1500 m.

Investigated Variables

Water: physico-chemical, nutrients, chlorophyll *a*, dissolved and particulate trace metals, ²²²Rn, ²²³Ra, ²²⁴Ra, ²²⁶Ra and ²²⁸Ra, particulate fractions of organic carbon, $\delta^{13}C_{COT}$, ²³⁴Th, ²³⁸U and Po and indirect pCO2 in water will be estimated by CO2calc program. **Sediments:** trace metals, total organic carbon, $\delta^{13}C_{COT}$ and the granulometry.

Preliminary results of the Albardão transect



The new sampling system (Figure 2) allow us to perform a clean sampling, essential for the accurate determination of Continental contribution of phosphate and silicate, corroborated by the inverse relationship with the salinity (Figure 3).

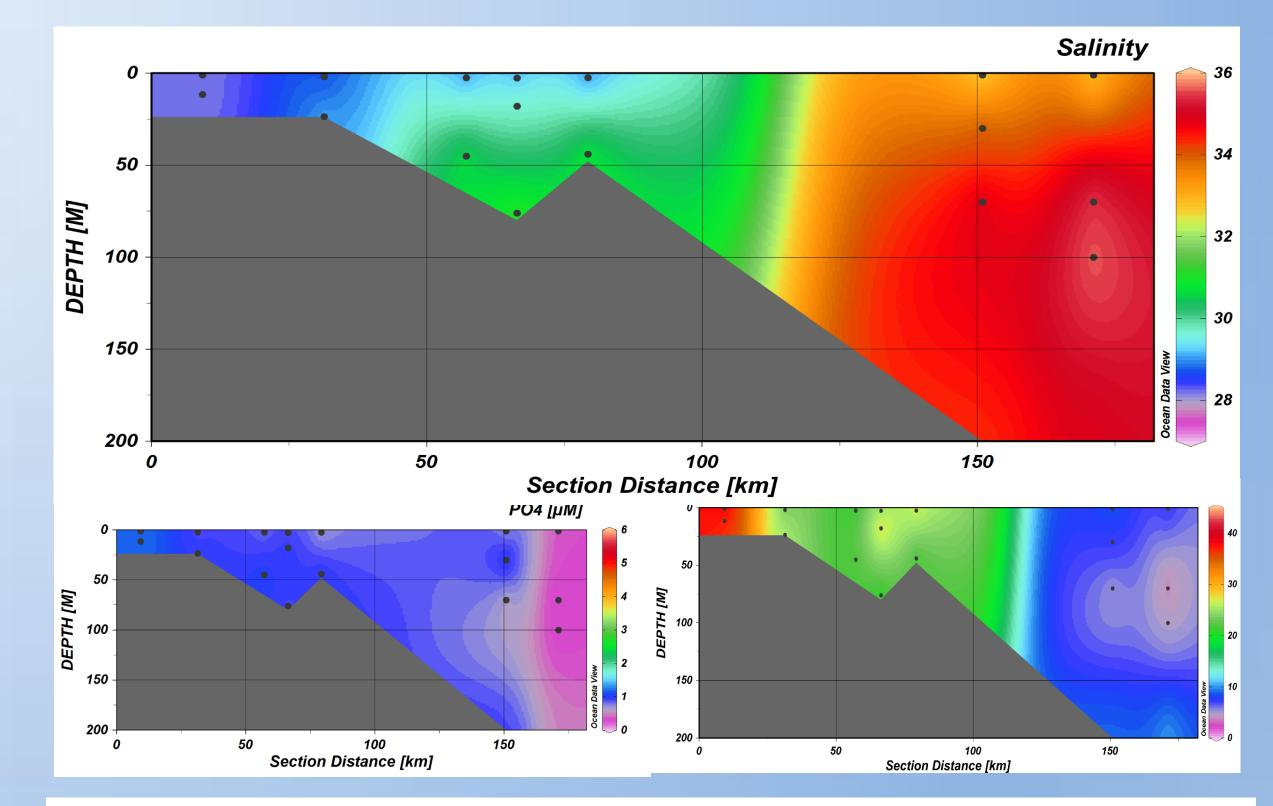
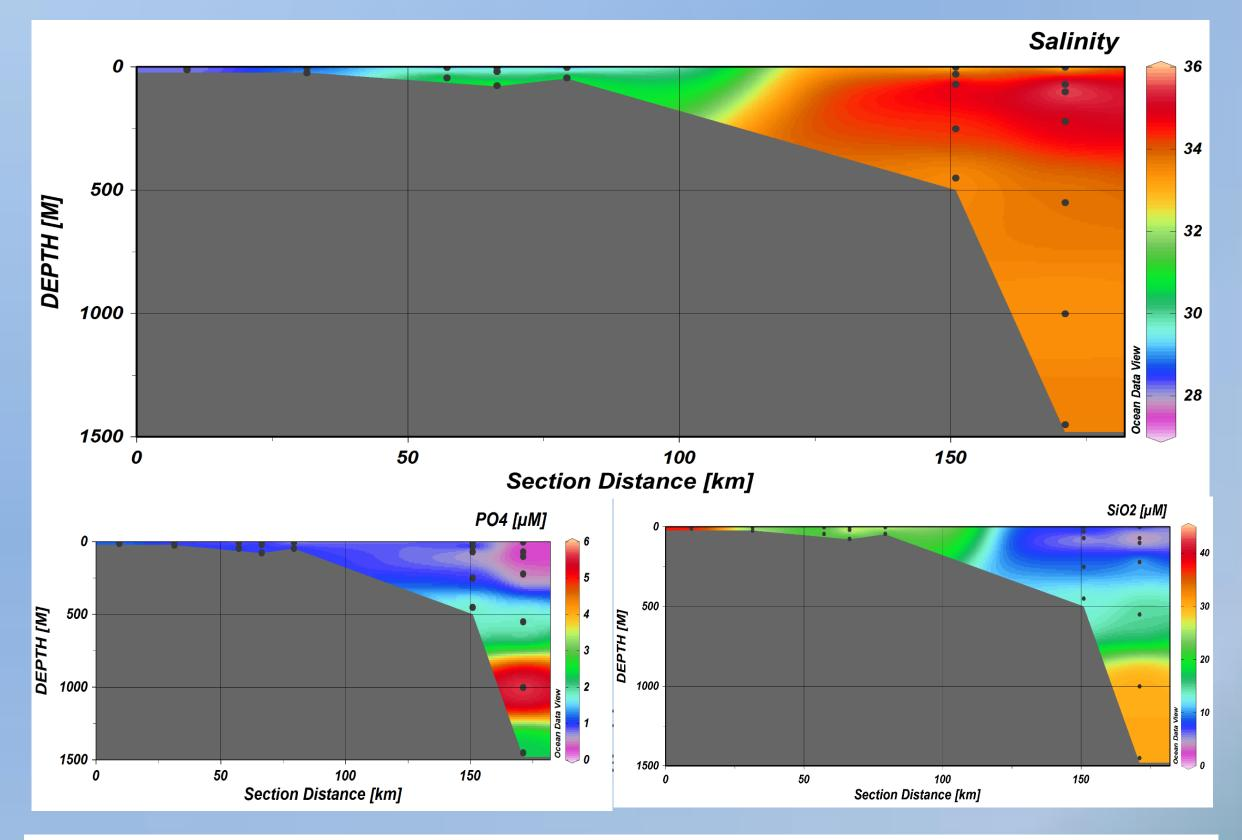


Figura 3. Salinity, Phosphate and Silicate distributions at shallow water (200m).



trace elements and their isotopes in seawater.




Figure 2. Clean system of Go-Flo bottles (24-bottle sampler of 12-liter) with Kevlar cable, operated by an Interocean winch.

- Different vertical patters at shallow (200 m) and deep water (1500 m) stations (Fig. 3 and 4).
- Evident enrichment for both nutrients at 1000 m deep. This suggests the presence of a distinct deep water mass (Fig. 4).

Advances to be achieved:

- Sampling procedure: clean container;
- Intercalibration procedures;
- Training of scientists, students and crew.

Collaborations with Brazilian and foreign universities are very welcome.

Figura 4. Salinity, Phosphate and Silicate distributions at deep water (1500m).

anp Agéncia Nacional

PRH - 27

ESTUDIOS AMBIENTAIS NAS ÁBEAS DE ATUAS DA INDUSTRIA DO PETROLIDO

Acknowledgement:





